

World Forum on Forests

# Requiem for Wilderness in Dhaka

#### Dhrubo Alam<sup>1</sup>, Fatiha Polin<sup>2</sup>, Afreen Ahmed<sup>2</sup> 1. Dhaka Transport Coordination Authority 2. Bengal Institute for Architecture, Landscapes and Settlements

PS 2.2 Changing Spaces and Places





### Introduction

- density in the world.
- decades of growing economy accelerated the unplanned rapid urbanization.



The capital of Bangladesh, Dhaka is a megacity with one of the highest population

Since the independence in 1971, it has become the sole administrative, economic and political center and the phenomena of influx of people increased significantly. Moreover,

From Google Map

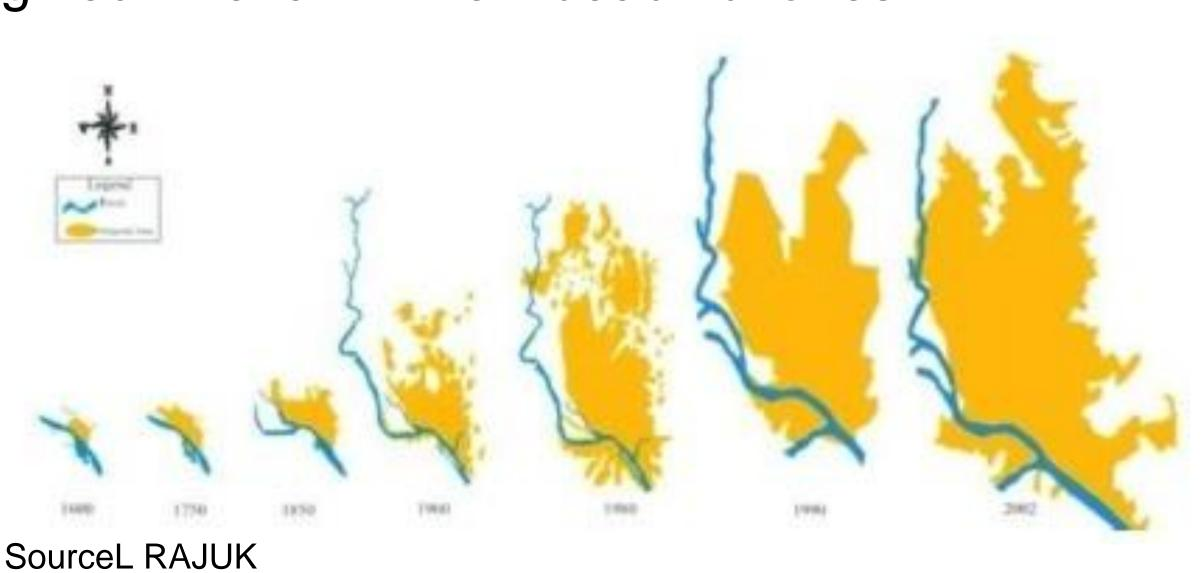


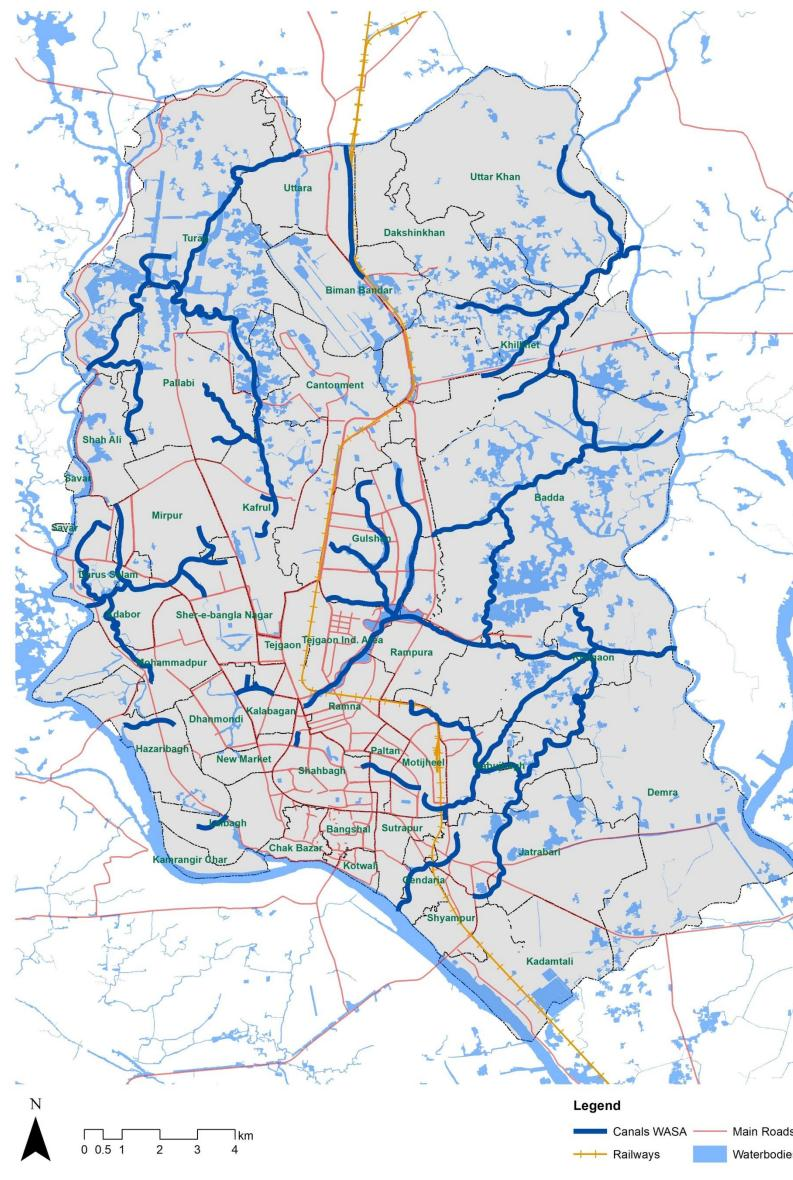




# Introduction

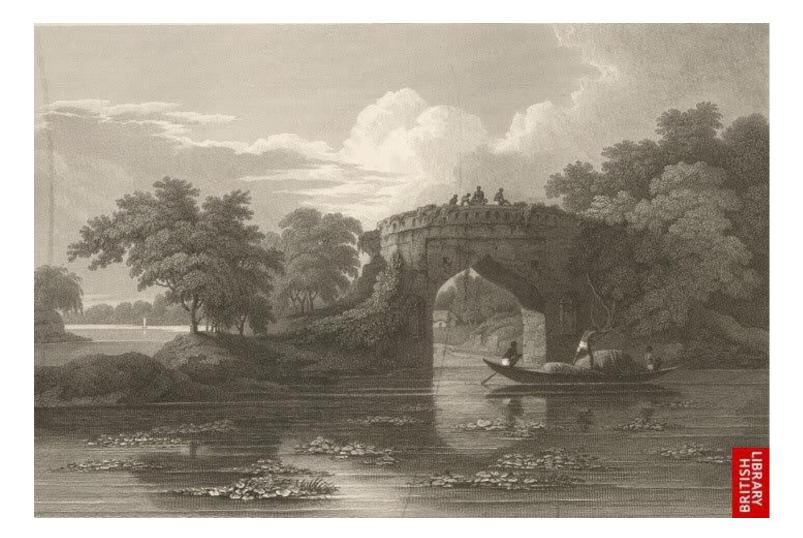
- Historical documents and records prove presence of marsh or shallow land and natural groves.
- There were also traces of wilderness and wildlife, canals for accessibility and drainage.
- On top these, Mughals passion for garden gifted Dhaka with few beautiful ones.







# Introduction







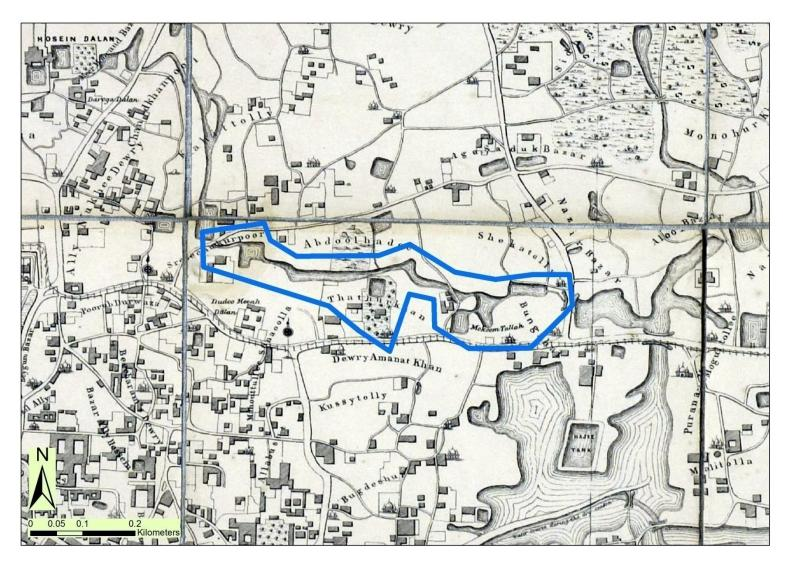
Source: British Library

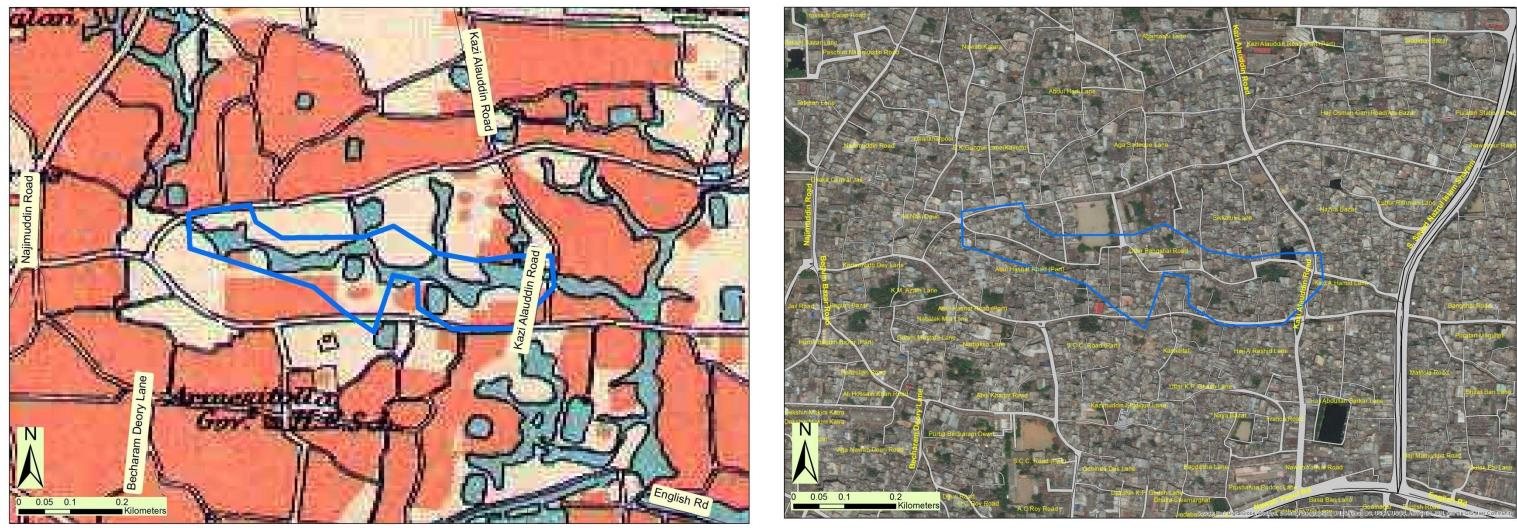


### Introduction


- successful or sustainable.

#### Transformation of Miran Jallah from 1859 to 2018





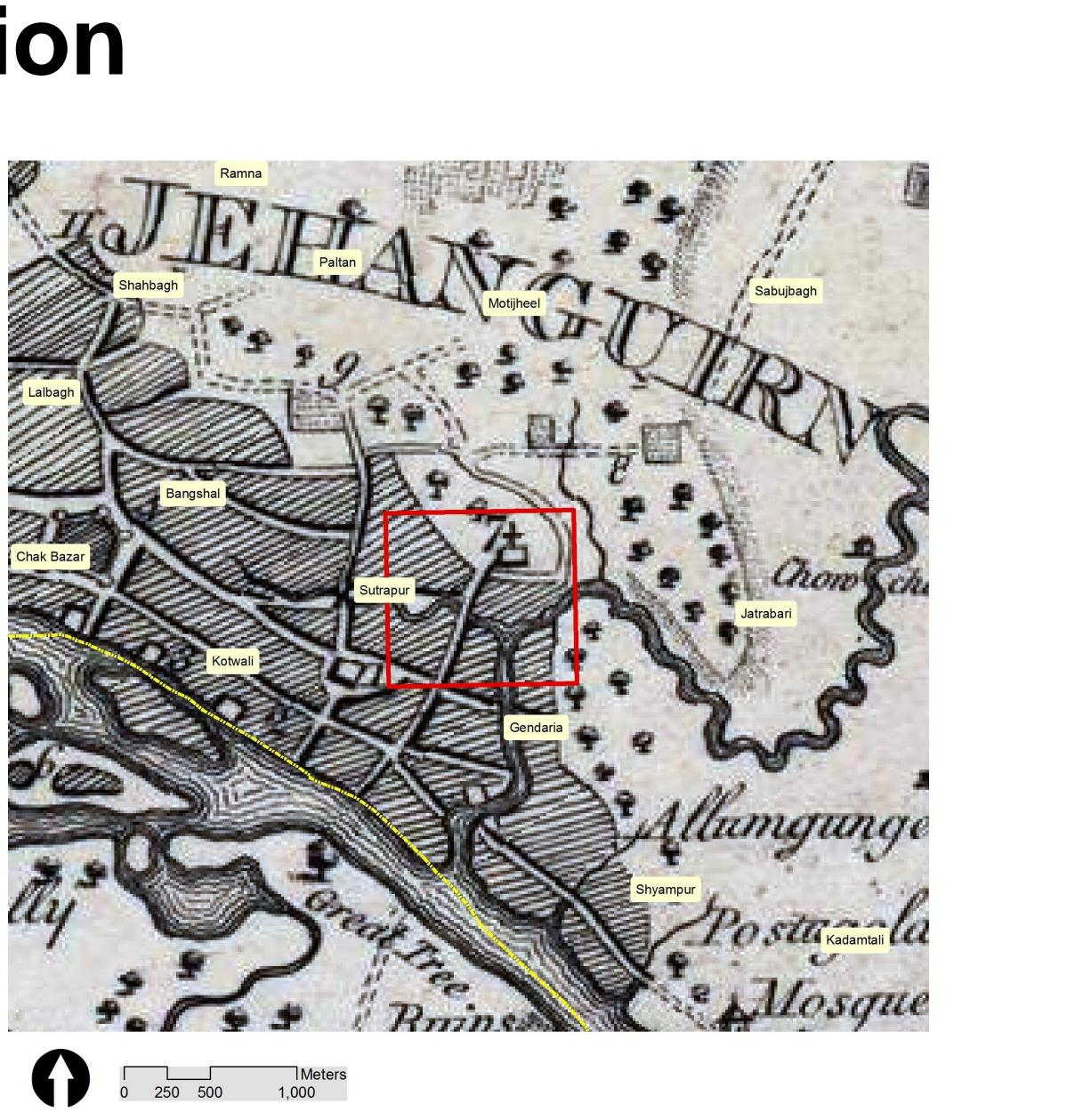
Started losing its greeneries, water bodies and open spaces. As a consequence, myriads of problems like waterlogging, air, water and noise pollution, congestion etc. emerged. Though, there have been projects on improving the situation, they never deemed

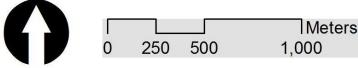




# Location

The chosen location is comprised of mainly two areas named Wari and Narinda; between them Narinda is older. There used to be lots of marsh land and forests around this block about 200 years ago. With the expansion of the city from the Mughal period (starting from 1610 AD), Narinda became important.

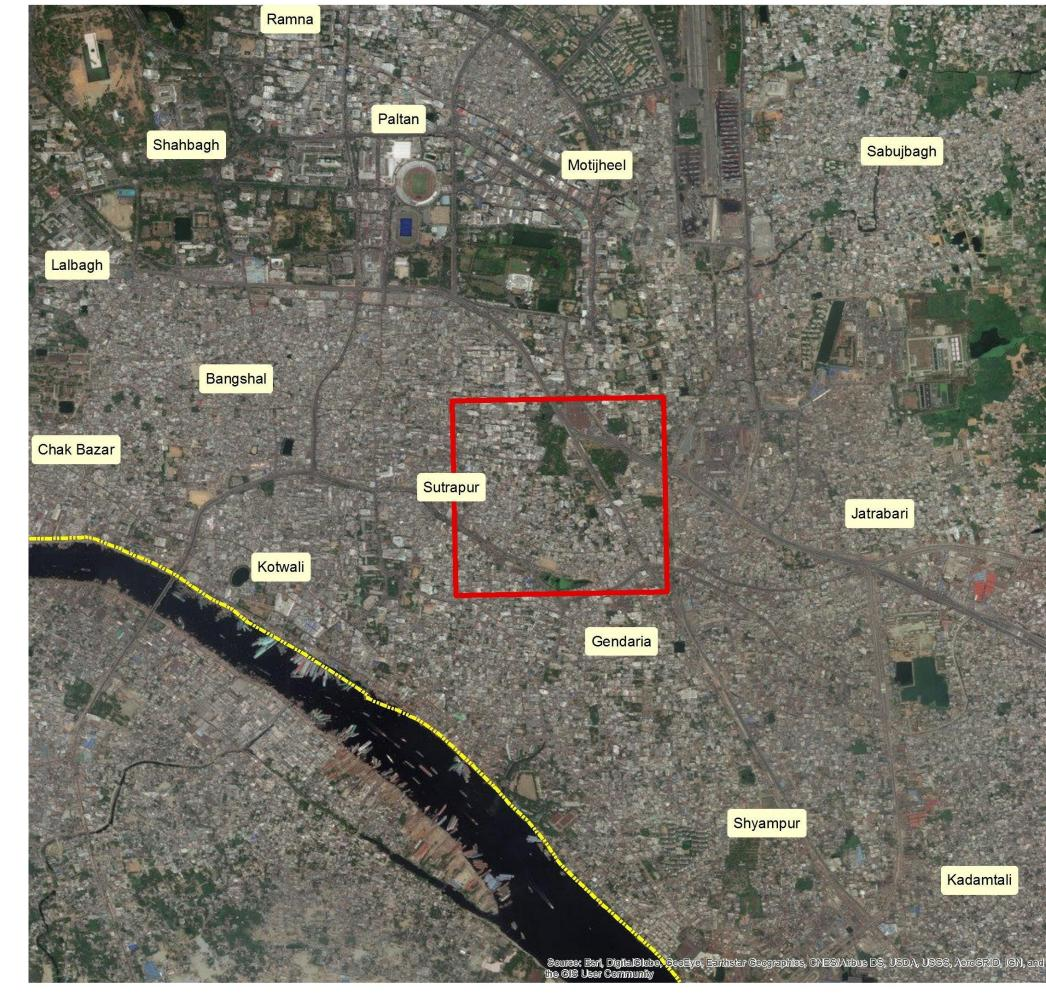


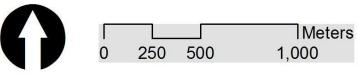




# Location

- But while the shift of power to the English happened, Dhaka started to shrink due to both political and economical turmoil. This part of the city lost most of its inhabitants and became a place for cemeteries, burial ground and wilderness.
- It is currently one of the most densely populated part of the city (actually in the world, with more than 50,000 people per sq. km area) and full of life. It has residential, commercial, small industrial blocks among its land-use.





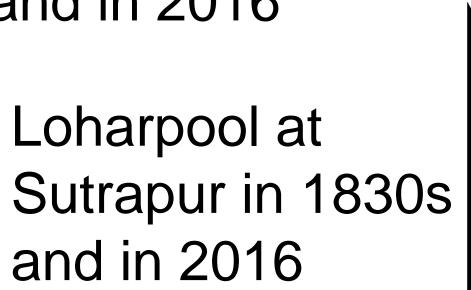





#### Past & Present



#### Narinda Cemetery in 1787 and in 2016







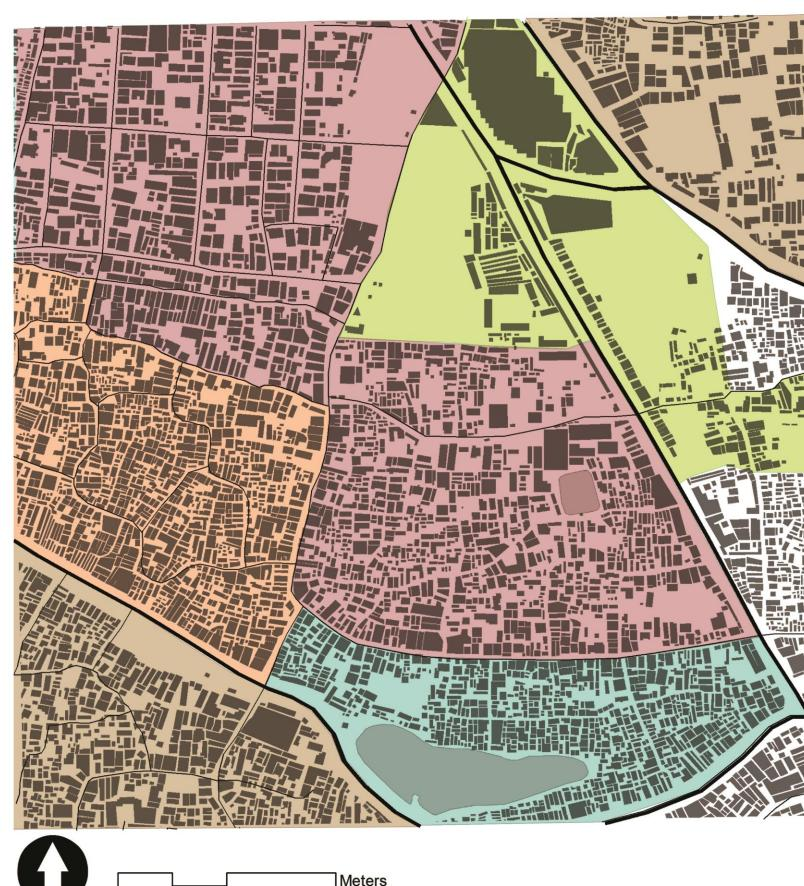




- It nearly represents all of the land usage typology of the city as a whole. 5 typologies of land usage pattern which is also common around the city have been defined.
- They are: (1) High density High-rise urban housing, (2) Urban green open space, (3) High density lowrise housing, (4) Water body condition, and (5) Mixed typology.
- By solving few of the problems of this area as a case study, an example can be proven to the city that urban forest can still be possible anywhere, even in such a precarious situation.

# Objective





260

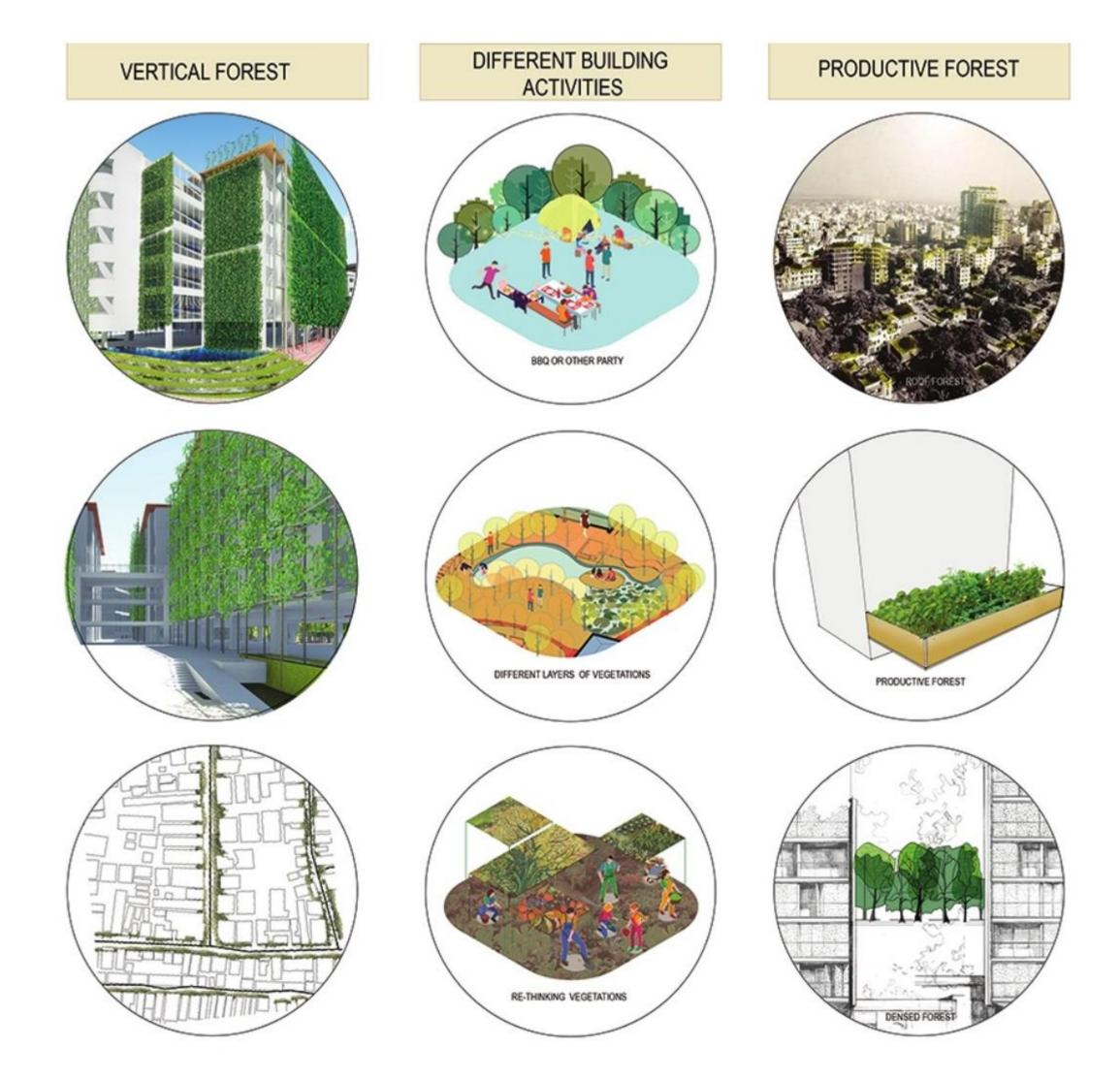


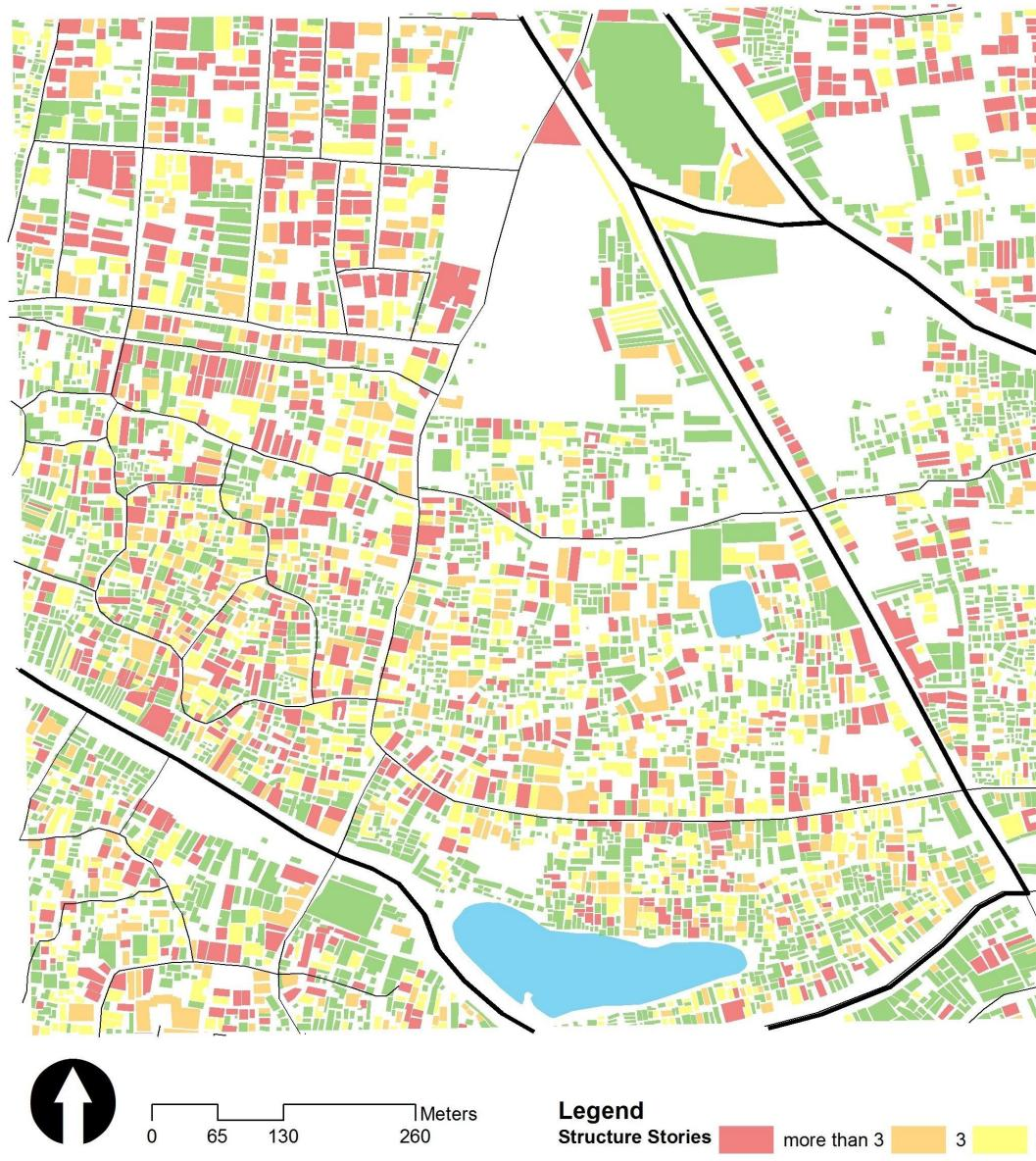






# Housing And Landscape





10





















#### Housing And Landscape



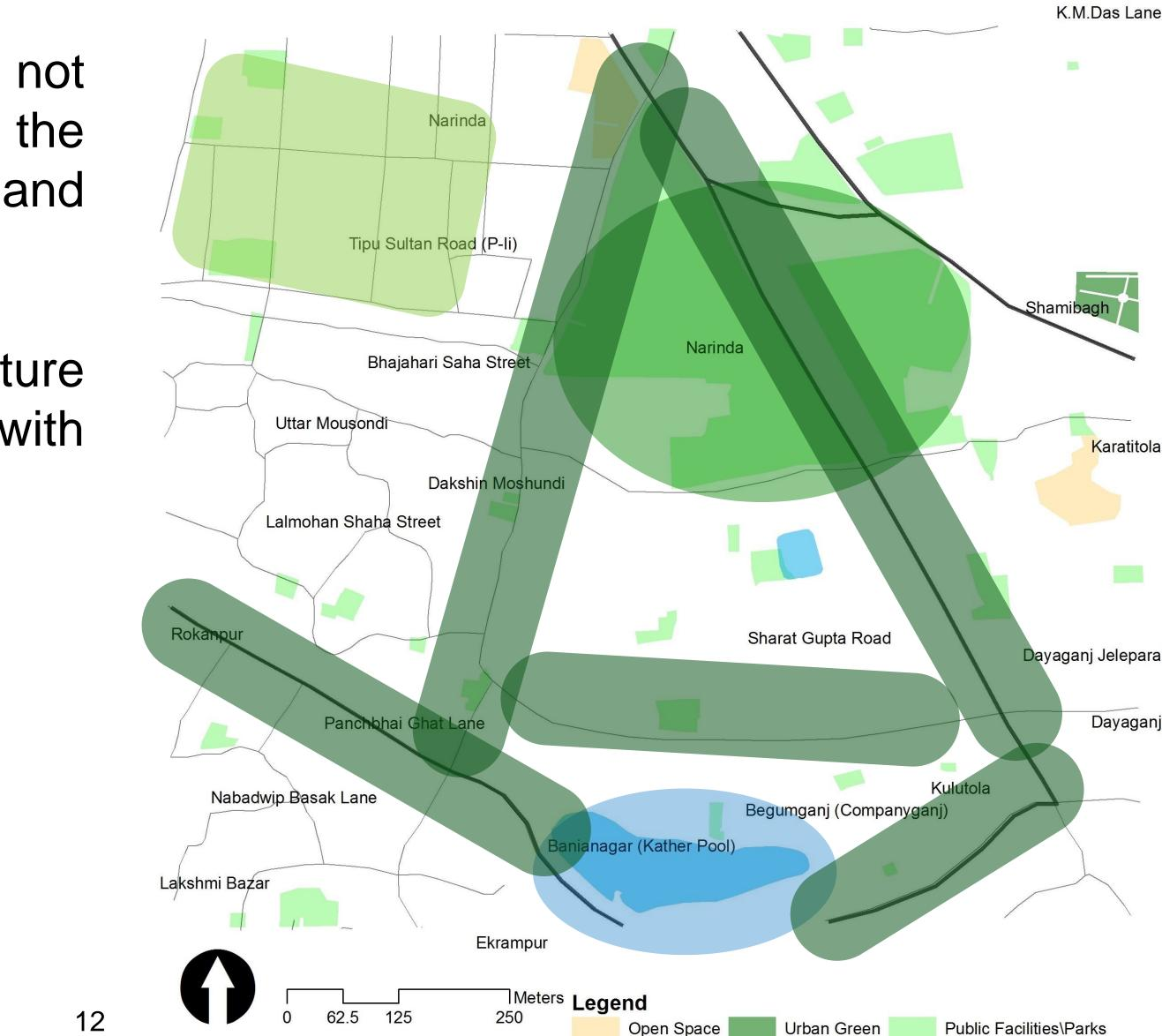






# **Housing And Landscape**

- The urban green will be achieved by not only designing and retrofitting buildings but also the roads, streets and corridors.
- The transportation network infrastructure will work as a linear park along with vegetations in the buildings.

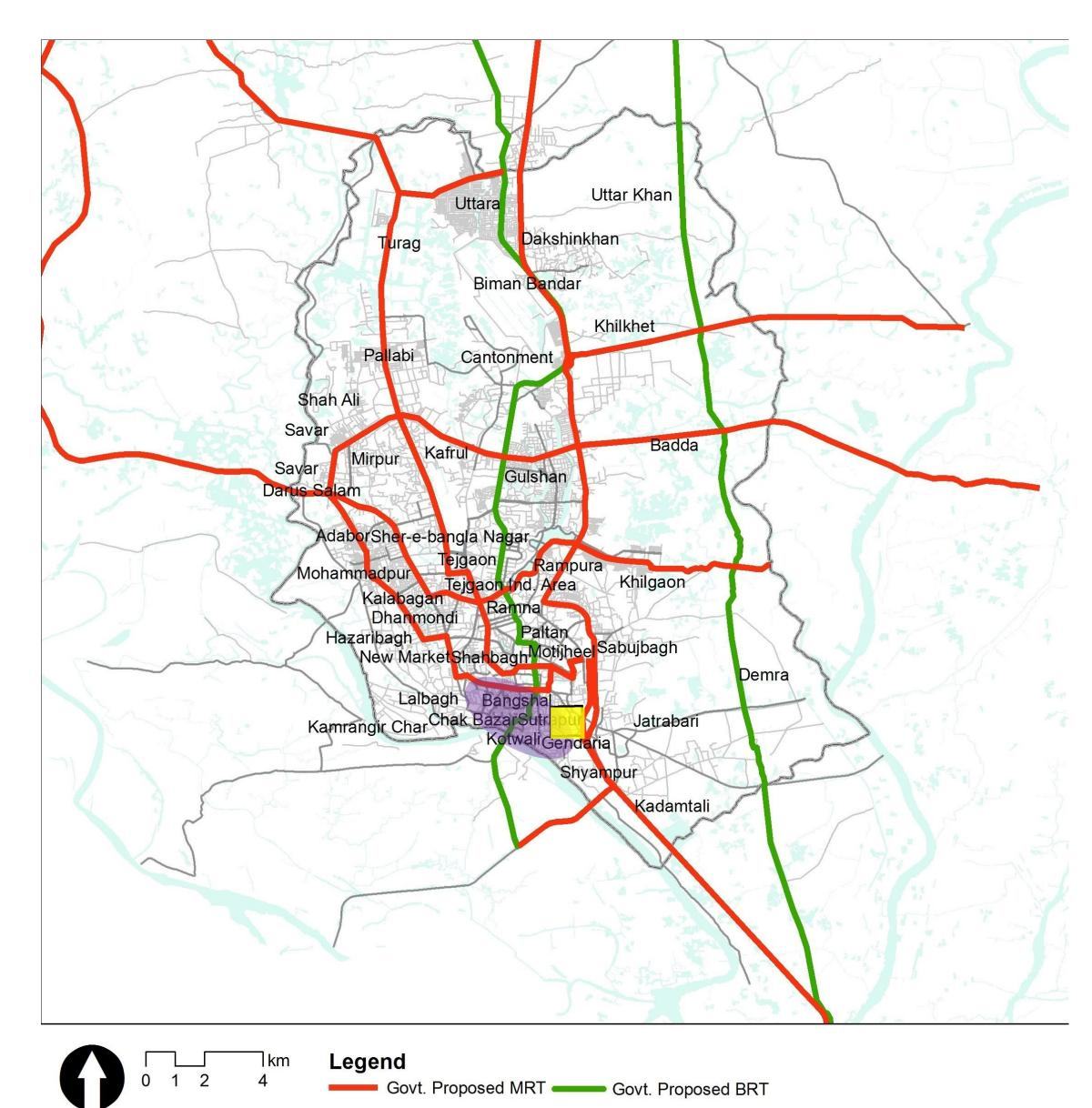




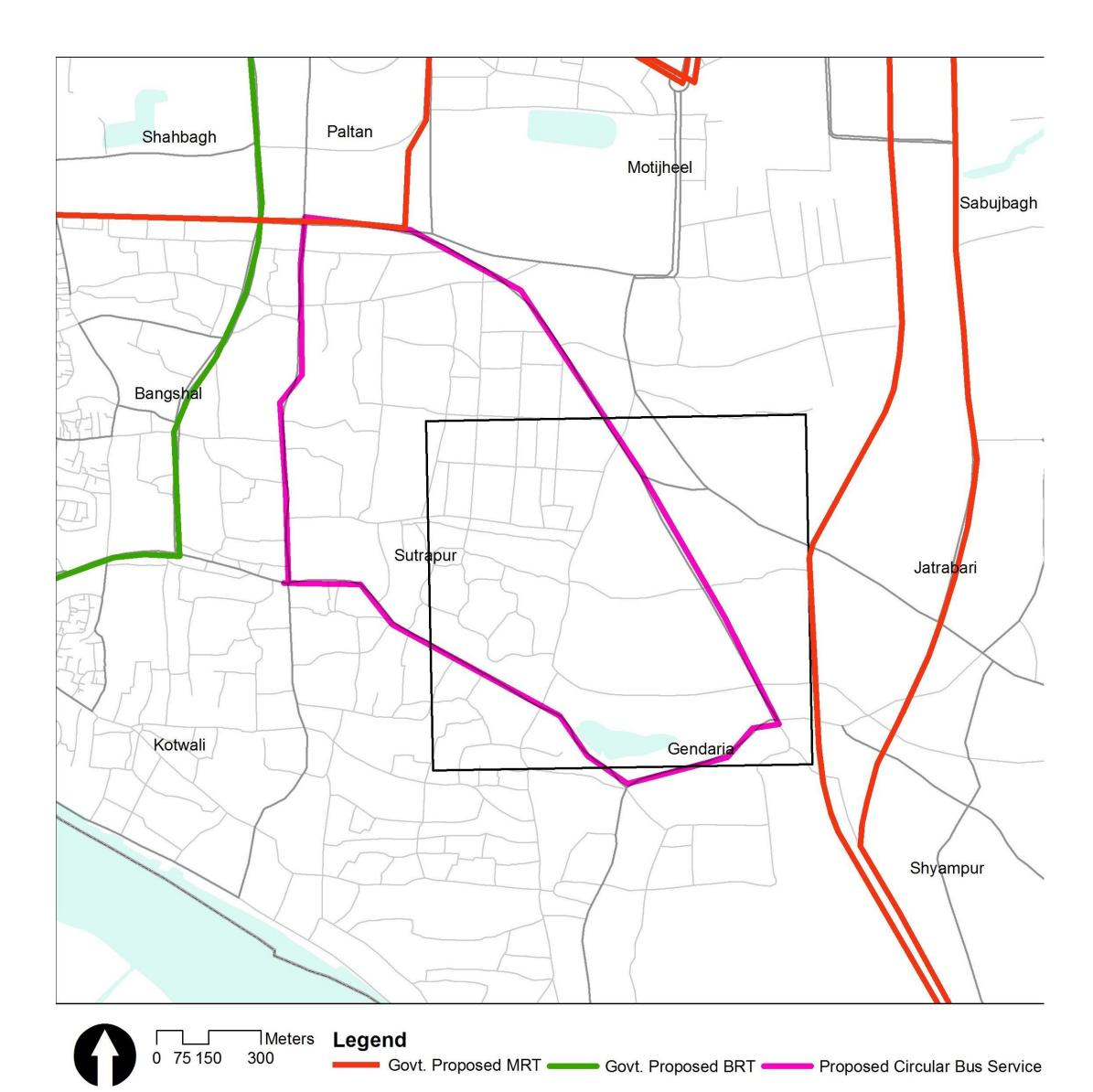


- From the mobility perspective, government has proposed an extensive plan for transportation emphasizing on public transport by introducing metro rail and bus rapid transit.
- But this portion of the city will not be covered by those facilities mainly because of narrow roads and extremely high demand for land.

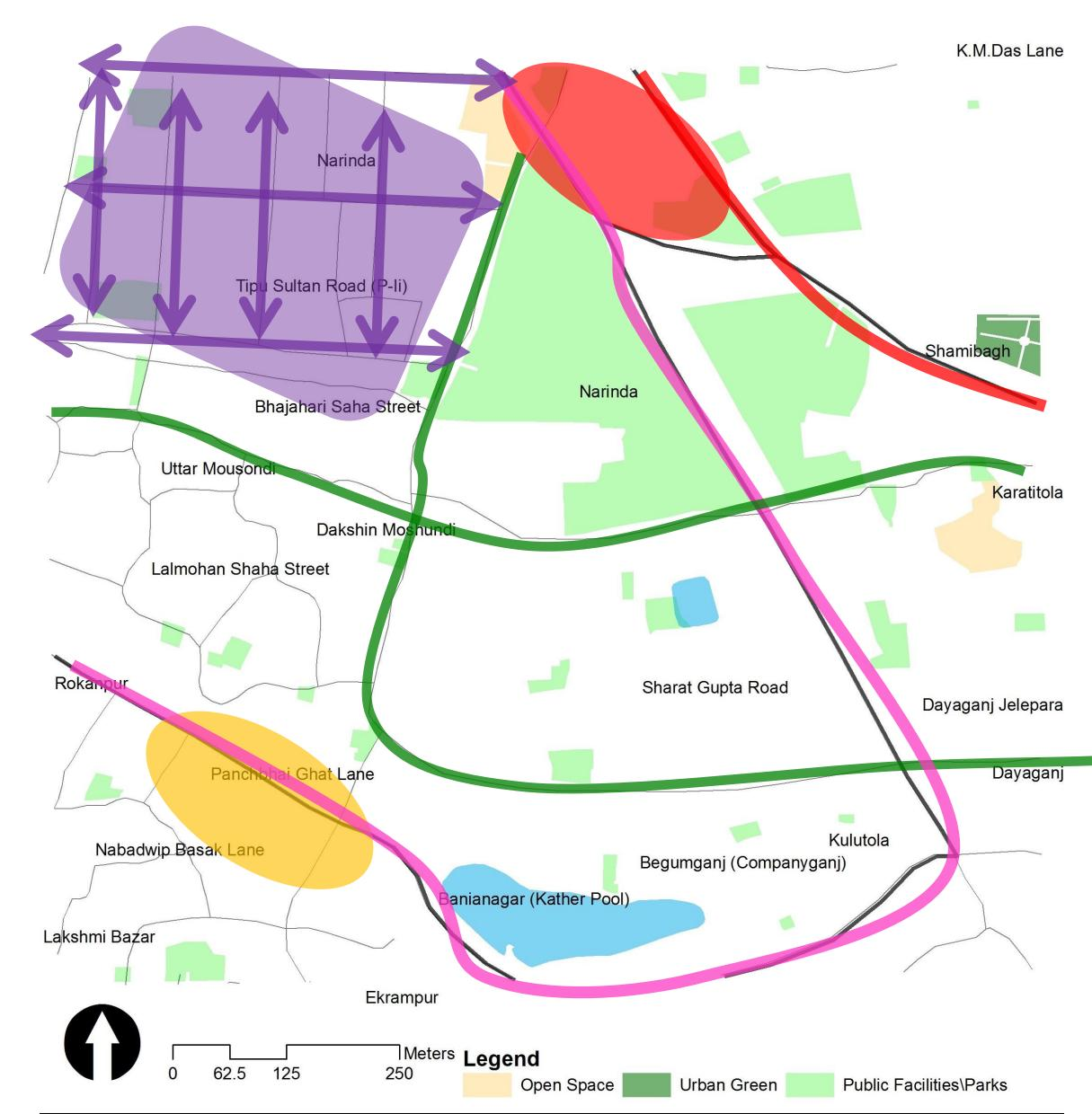
### **Transportation Network**







#### **Transportation Network**



14



# Conclusion

- The selected area can be termed as a transitional area in between old and new part of the Dhaka city.
- The transformation of this area will create new connections with the relatively newer part of the city; coupled with an increase in accessibility and livability.
- The urban design proposal and interventions suggested here can definitely be replicated around other parts of the city. For example, areas with large marsh lands, and water bodies (like northern side of Mirpur) could use this as a suggestion.

